

ARMY GEOSPATIAL ENTERPRISE NODE





Enabling
Geospatial
Information
Dominance



Educate aborate



Table Of Contents

What is the AGE? > 04

What is the AGE Node? ▷ **06**

Research and Development > 09

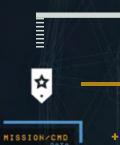
Interoperability > 10

Certification > 11

Collaboration D 12

About Us > 14

AGE Node





The Army Geospatial Enterprise (AGE) is an integrated system of technologies, standards, data, organizations and processes that deliver a Standard and Shareable Geospatial Foundation (SSGF) at all echelons.

The Army Geospatial Center (AGC) leads the implementation of the

AGE, which enables a consistent, content-managed SSGF. An SSGF

is a common set of imagery, maps, elevation and feature data that

provides the base data for a Common Operating Picture (COP).



STANDARD AND SHAREABLE GEOSPATIAL FOUNDATION

Mission-specific data can be layered on top of the SSGF to support all warfighting functions.



































What the



LOCATED AT THE AGC, THE AGE NODE IS AN EVALUATION SPACE THAT CONTAINS CURRENT OR PLANNED VERSIONS OF THE ARMY'S KEY MISSION COMMAND AND INTEL SYSTEMS THAT PROVIDE OR UTILIZE GEOSPATIAL INFORMATION.



EVAL



CURRENT



FUTURE SYSTEMS



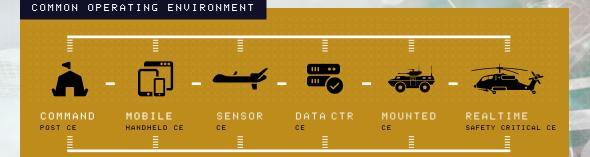
THE AGE NODE SIMULATES THE AGE WITHIN OPERATIONAL MISSION COMMAND SYSTEMS.



Benefits of Using the AGE Node



- Advance geospatial research and improve geospatial interoperability.
- Buy down risk for transition to and implementation of geospatial technologies and information.
- Evaluate geospatial standards, data formats and architectures against fielded systems to understand potential impacts and improvements to interoperability.
- Shape Department of Defense (DoD) and defense-industry products.



Ottica Capa

THE VAST MAJORITY OF US ARMY SYSTEMS CANNOT CONSUME GEOSPATIAL WEB SERVICES DUE TO LACK OF NETWORK BANDWIDTH AND/OR STANDARDS COMPLIANCE.

Here's how researchers, engineers, scientists and soldiers use the AGE Node to solve this problem:

- >_Mimic the constraints of the operational environment, including limited network access, large file sizes, multiple data formats and standards, and competing software packages and versions.
- >_Evaluate technologies for exploitation, visualization, interoperability and their ability to meet the future needs of the warfighter.
- >_Utilize fielded and future US Army systems and applications, as well as emerging commercial, government and open source technologies in a simulated operational environment.
- >_Develop applications, assess capabilities and evaluate barriers to geospatial interoperability.

ilities



R+D

The AGE Node was designed and built to let researchers work with the fielded Army Mission Command systems so they can tailor their research to the operational environment as it relates to achieving an AGE.

With access to hardware, software and a robust virtualized environment, the AGE Node helps guide research against AGE gaps while buying down risk for US Army programs, enabling successful transition of basic and applied research and minimizing risk and lifecycle cost to the customer.



Enabling leading-edge experimentation

- ▼ TESTING OPTIMAL WORKFLOWS AND DATA FORMATS, LEADING TO THE SUCCESSFUL ADOPTION OF NEW INDUSTRY FORMATS (E.G., GEOPACKAGE).
- VALIDATING PERFORMANCE AND INTEROPERABILITY OF MATERIAL SOLUTIONS.
- UTILIZING USER JURIES FOR PROGRAMS OF RECORD.





Interoperability

>>>

The AGE involves hundreds of applications and Mission Command systems such as Spider, Enfire and Command Post. It also involves varying infrastructure, network capabilities and operational constraints. Systems and applications must integrate and function across these areas.

Here's how DoD and industry partners use the AGE Node to demonstrate and resolve interoperability challenges within the geospatial domain:

- >_Integrate new R&D and resolve interoperability issues throughout the development lifecycle.
- >_Evaluate geospatial standards and implementations (e.g., Open Geospatial Consortium and National System for Geospatial Intelligence standards and profiles).
- Implement the correct standards and profiles early to ensure that they can receive the content-managed SSGF, enabling a COP.
- Reduce transition and fielding risk and, ultimately, implementation cost.



COMMAND POST SYSTEMS





Advancing geospatial expertise

- DEVELOPING TEST AND EVALUATION PROCEDURES FOR GEOSPATIAL STANDARDS AND CAPABILITIES.
- **FACILITATING DEVELOPMENT OF AGE** CERTIFICATION.
- **ENABLING A MORE COMPLIANT** ENTERPRISE.





ENFIRE



CERTIFICATION





Geospatial interoperability is critical to providing situational awareness to the warfighter.

Interoperability is achieved through consistent implementations of standards profiles, data models and architectures. The Army **Geospatial Information Officer is** responsible for certifying geospatial interoperability in accordance with Army Regulation 115-11.

The AGE Node provides an environment where program managers can bring systems for evaluation and assessment of geospatial interoperability prior to Army Interoperability Certification (AIC).

Collaboration

Advancement of AGE applications and capabilities requires experimentation, collaboration and coordination with a variety of DoD entities, coalition mission partners, federal agencies, industry partners, academia and other technology providers. The AGE Node provides an ideal environment for collaboration.

Here's how our partners use the AGE Node to innovate and shape technologies:

- >_Provide industry with insight into the unique limitations technological, environmental or policy-oriented of the AGE operational environment.
- >_Partner with industry to enhance commercial geospatial information and services technology.
- >_Identify and experiment with commercial or open-source technologies that fill gaps in AGE requirements.
- >_Support geospatial interoperability assessment and certification.





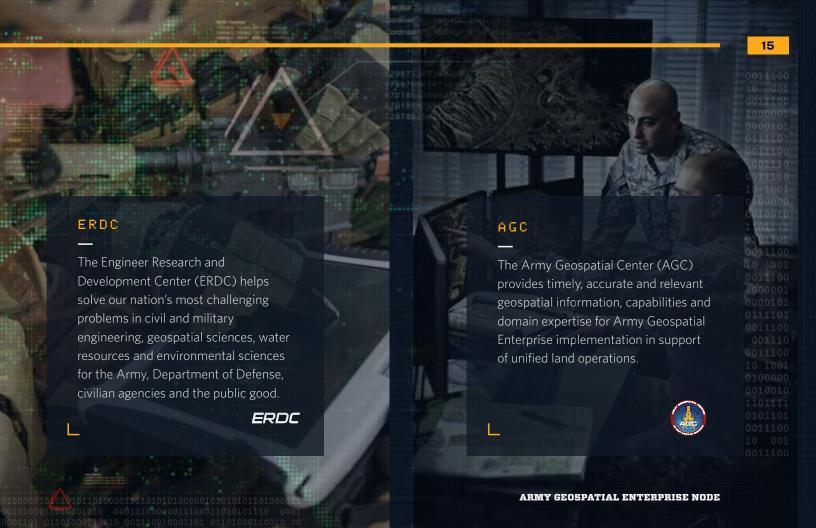
About Us

Delivering a
Standard and
Shareable
Geospatial
Foundation.

USACE

US Army Corps of Engineers (USACE) delivers vital public and military engineering services; partnering in peace and war to strengthen our nation's security, energize the economy and reduce risks from disasters.







Are you interested in utilizing the AGE Node to tackle your geospatial challenges?

Call: 703-428-8126

Email: agenode@usace.army.mil

US ARMY GEOSPATIAL CENTER

7701 TELEGRAPH ROAD

ALEXANDRIA, VA 22315-3864

703-428-3736

WWW.USACE.ARMY.MIL

AGC.PUBLICAFFAIRS@USACE.ARMY.MIL